

CALLER Y MARKEN

## Marina di Portofino<sup>®</sup>

# the Mediterranean





## THE EIGHTH WONDER OF THE WORLD

# PORTOFINO



# PORTOFINO

## THE PEARL OF THE MEDITERRANEAN



# PORTOFINO

## BY NIGHT





### I LOVE PORTOFINO

"I found my love in Portofino." So sang the Italian crooner Fred Buscaglione in his 1958 hit. Love in Portofino, thereby making this pretty little port the queen of "La Dolce Vita" of that era.

The historic fascination of this place, which the Romans called Portus Delphini ("the Port of the Dolphins"), has a timeless quality. It nestles in the rich vegetation of the promontory, a protected area both in terms of land and sea. The old workshops may have been replaced by designer label fashion stores, but the multi-coloured houses and little alleys are unchanged. And in the high season the town's population will jump from a few hundred to several thousand, thanks to the influx of tourists.

In the bars and restaurants in the main square you can take your place alongside polticians and industrialists, European royalty, not to mention film stars, professional footballers, the owners (and their guests) both of yachts moored in the port, and of villas hidden in the lush vegetation.

In order to enjoy the view you should make your way up to the Church of San Giorgio (St. George) and the Castello Brown (Brown Castle) which dominate their surroundings. From here a path immersed in rich vegetation will take you to the lighthouse at the tip of the promontory. The more athletic among you can walk along the mountain's coastal path to the bay of San Fruttuoso and its ancient abbey. The views along the way are breathtaking.

### A WELL PROTECTED AREA

Around the Portofino promontory there is a marine protected area which bears the same name. This features the only complete marine reserve area (zone A), Cala dell'Oro (Inlet of Gold). No sailing, mooring or anchoring is allowed in this area. Along the coastline that runs from the tip of Portofino to Punta Chiappa (Zone B) boats longer than 23.99 metres are not allowed to sail. An exception is, however, made for the access channel to San Fruttuoso, which is accessible for vessels less than 24 metres in length. The rules are less strict for Zone C, which comprises the bays of Paraggi and Portofino, as well as the area between Punta Chiappa and Carnogli, where it is possible to sail at right angles to the coast in order to reach the anchoring points designated by the local authority (www.portofinoamp.it).

On land, the park of Portofino (www.parcoportofino.com), with its 80 km of paths in little more than 1,500 hectares, is a veritable paradise for nature lovers. It also features a surprising variety of natural habitats. The area includes the towns and villages of San Rocco di Camogli, San Nicolò, Nozarego and San Sebastiano, as well as important examples of rural archaeology, including windmills and olive presses.



#### **MARINA DI PORTOFINO** The most famous harbour in the world

CAFFE EXCELSIOR®

- One of the prettiest places on the planet
- Most famous harbor in the world
- Ferries, yachts, ships
- Size (small)
- Services
- Typical Ligurian fisherman village with tall colorful houses around the harbor

- Unique mix of shops, restaurants, boutiques, art galleries
- Great destination for cruisers





#### SAN MARTINO SAN GIORGIO CHURCHES

#### CASTELLO BROWN

#### LA PIAZZETTA







#### PORTOFINO LIGHTHOUSE

#### PORTOFINO NATURAL PARK

#### LA CERVARA

#### S. FRUTTUOSO





### **MAIN PIAZZA AND MARINA** The Heart of Portofino

I I III

14

Dix.

111114104

#### The Harbour

• Portus Delphini

STATE.

- Host of naval and commercial ships during its history
- Today mainly used for yacths, ferries, ship tenders





#### The Piazzetta

- Italian Historical Site
- Restaurants, cafes, tourist shops, art galleries













- Art exhibitions, paintings, handcrafts
- Venue for cultural events




## **CASTELLO BROWN**

A dream location hanging between sky and sea



- Ancient forftification (1425)
- Transformed into a private residence in 1867
- Bought by Portofino Municipality in 1961







## SAN MARTINO AND GIORGIO CHURCHES

Simple and Charming



222

#### **Church of San Giorgio**

- Built in the XII Century
- House of the relics of San Giorgio, patron of Portofino
- Spectacular views of Portofino bay and Mediterrean Sea



- Builit in the XII Century in Romanesque Lombard style
- Stunning modern bronze door
- House of important sculptures and paintings










### **PORTOFINO LIGHTHOUSE** Stunning Views and Tranquil Walk








- Built in 1870
- Scenic Path
- Stunning views over the Gulf
















### **PORTOFINO NATURAL PARK** Outdoor Portofino



- Guided Excursions
- Night tours and organized activities



#### • Founded in 1935

- Exceptional variety of microenvironments and ecosystems
- Features 80 km of trails running through the main attractions: Punta Chiappa, San Fruttuoso and Portofino







## SAN FRUTTUOSO DI CAMOGLI

Gorgeous and secluded



• Natural and scenic attractions

- Underwater statue of Christ
- Delicious beachfront trattorias
- Secluded beach
- Part of Portofino Regional Nature Park





- Small fisherman village south of the promontory
- Old abbey built by Greek monks in the 10th Century
- Donated to FAI (Italian Environment Fund) by the the Doria family











#### Anchorage Area



### **Portofino Marina**

Technical info







### **Portofino Marina**

**Portofino Servizi Turistici – Head office** Piazza Martiri dell'Olivetta, 23/1 Portofino 16034 (Ge) – Italy

Tel: +39 0185 269580 Fax: +39 0185 267404 Email: info@marinadiportofino.com Web: www.marinadiportofino.com



Head office



Contacts: Giorgia Collalti Sales & Marketing Manager Tel. (mobile): +39 342 908 1714 Email:

